

RegCM3

Lisa C. Sloan and Mark A. Snyder
Climate Change and Impacts Laboratory
Dept. of Earth and Planetary Sciences
University of California, Santa Cruz
NARCCAP User's Meeting | February 14, 2008

RegCM3 Details

- Hydrostatic equations
- Sigma coordinates in vertical (terrain following)
- BATS1E land surface model
- Zeng ocean flux parameterization (atm/ocean fluxes)
- SUBEX large scale precipitation parameterization
- Grell convective precipitation parameterization
- CCM3 radiation scheme
- Pal et al. 2007, Bulletin of the American
 Meteorological Society (BAMS) provides more info

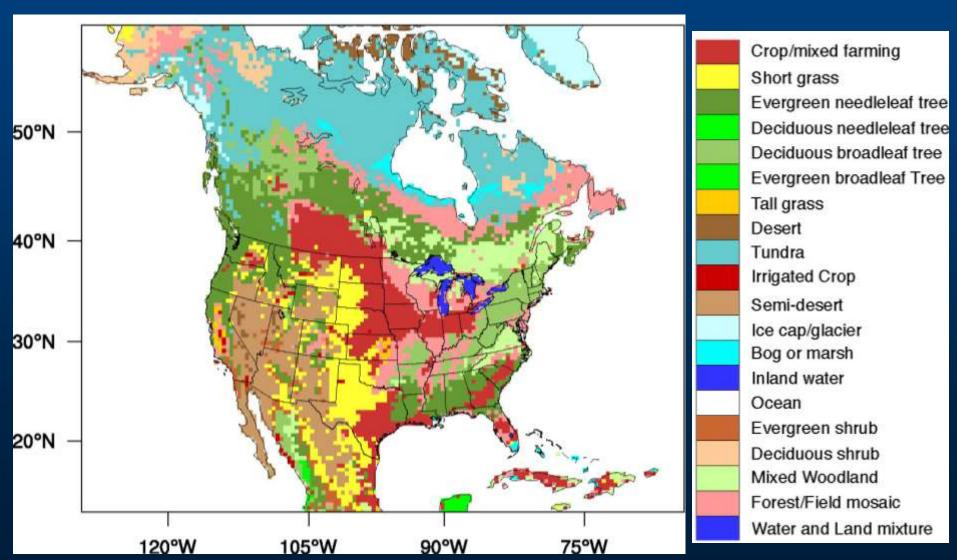


RegCM3 Domain Details

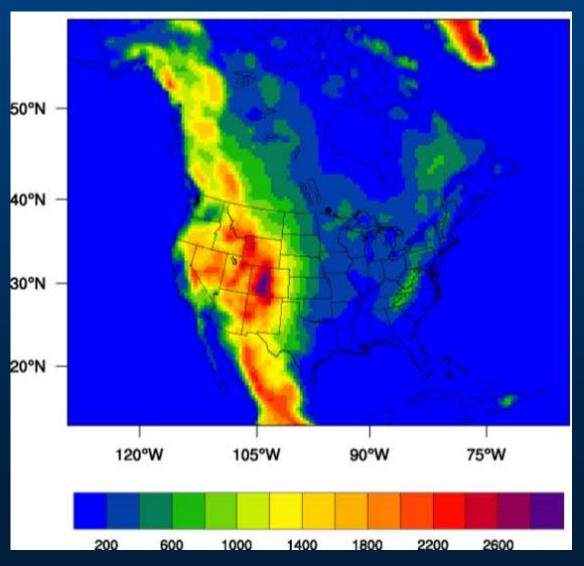
- Horizontal resolution of 50 x 50 km
- Vertical resolution of 18 levels
- Rotated Mercator projection, 130 northsouth grid cells, 160 east-west gridcells
- Centered over North America at 47.5 N and 97.0 W



RegCM3 Land Cover Types

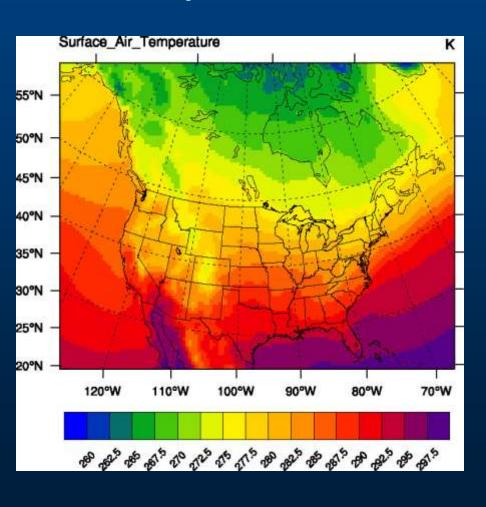


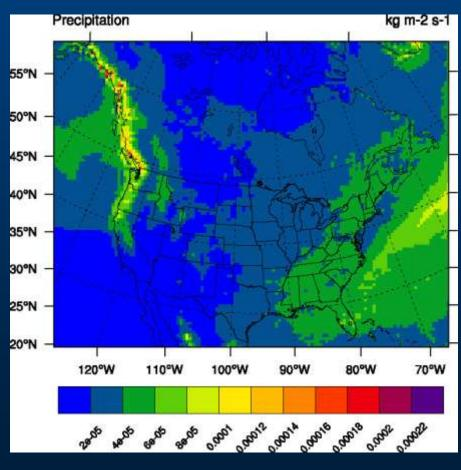
RegCM3 Topography (m)





Temperature and Preciptation - samples from NARCCAP control run







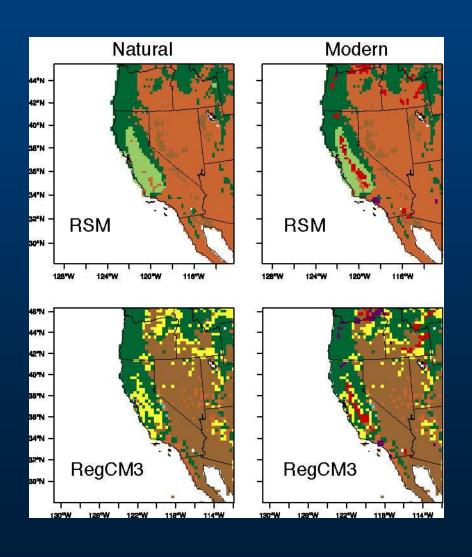
California Energy Commission (CEC) Land Cover Intercomparison

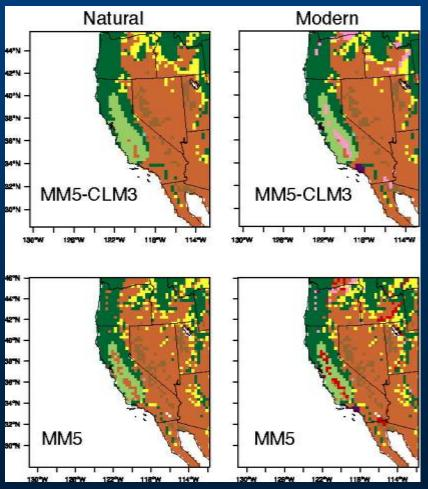
- Four regional climate models RegCM3 (UCSC), MM5-CLM3 (LBL), RSM (Scripps), MM5 (UC Davis)
- Comparison of potential natural land cover to modern land cover
- Seasonal impact 1995 1996
- Kueppers et al., 2008 Global and Planetary Change

decompressor are needed to see this picture.

UC SANTA CRUZ

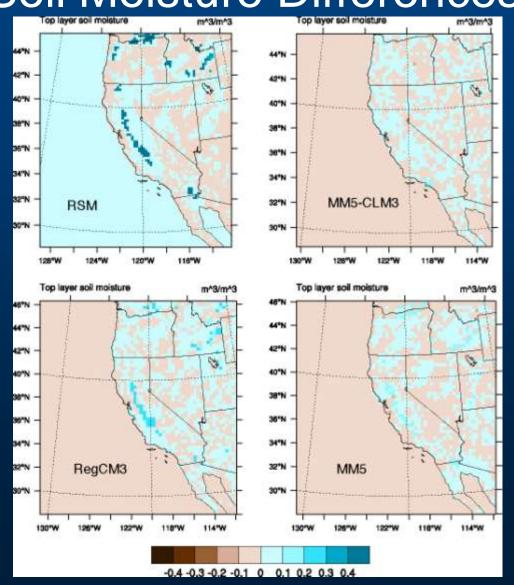
Modern and Natural Land Cover





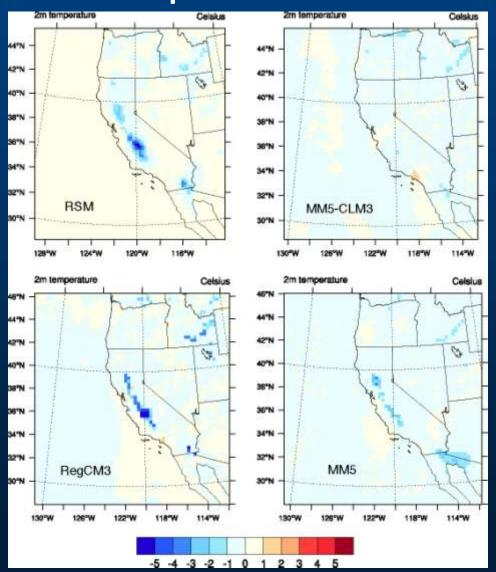
UC SANTA CRUZ

Soil Moisture Differences





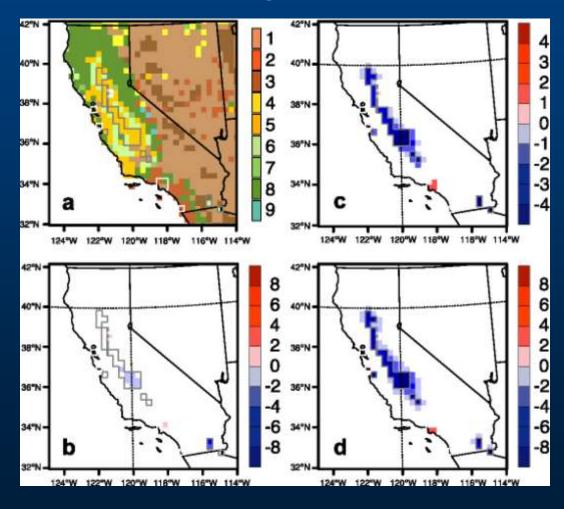
Surface Temperature Differences





Climate study of the Irrigation Cooling Effect with RegCM3

- Extension of CEC runs to 20 years in length
- Kueppers,
 Snyder, and
 Sloan 2007
 GRL





Year to Year Variability

- Wet years and dry years identified
- Impact of irrigation in wet and dry years is nearly the same

