NARCCAP and National Climate Assessment

Kenneth E. Kunkel NOAA Cooperative Institute for Climate and Satellites – NC North Carolina State U. and National Climatic Data Center

National Climate Assessment

- 1990 Global Change Research Act mandated national climate assessments every four years
- Assessment reports in 2000 and 2009
- Range of activities being undertaken toward a 2013 report
- National climate assessment office within US GCRP
- Kathy Jacobs is the Director of the NCA
- Federal Advisory Committee (National Climate Assessment Development and Advisory Committee-NCADAC): will write report; first meeting Apr 4-6

Report

- Target date for draft is June 2012
- As with previous reports, will likely include region and sector sections
- Goal is to maximize participation in the preparation of material for the NCADAC
- Highly Influential Scientific Assessment

Possible Regional Products

- Regional Climatology: Description of those climate aspects closely linked to societal vulnerabilities and to those aspects where trends have been occurring
- Regional Climate Outlooks: A set of basic climate outlook data and narratives that are scientifically sound, based on the state of the art, and in a form that is usable for impacts and adaptation studies

Possible Regional Foci in Regional Climatologies

- Northeast-nor'easters, urban heat waves, extreme precipitation
- Southeast-drought, heat waves, hurricanes
- Midwest-growing season weather, Great Lakes water levels, extreme precipitation
- Great Plains-drought, winter storms, heat waves
- Southwest-drought, heat waves, fire weather
- Northwest-extreme precipitation, winter storms, mountain snowpack
- Alaska-coastal storms, temperature (permafrost), drought (forest fires)
- Islands-sea level, hurricanes, drought
- Coasts-hurricanes, sea level, winter storms

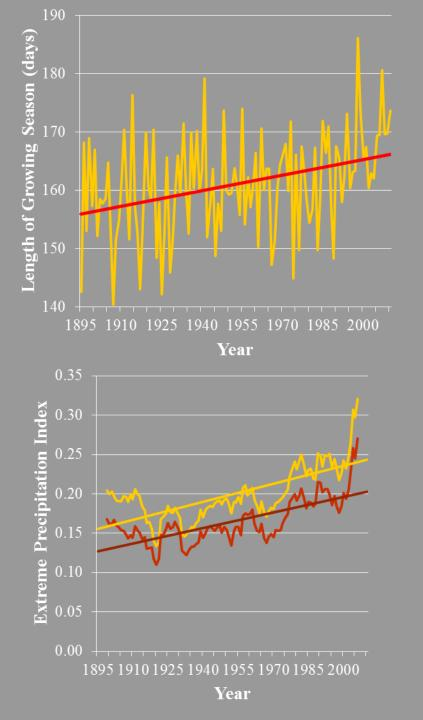
Contents of Draft Midwest Climatology

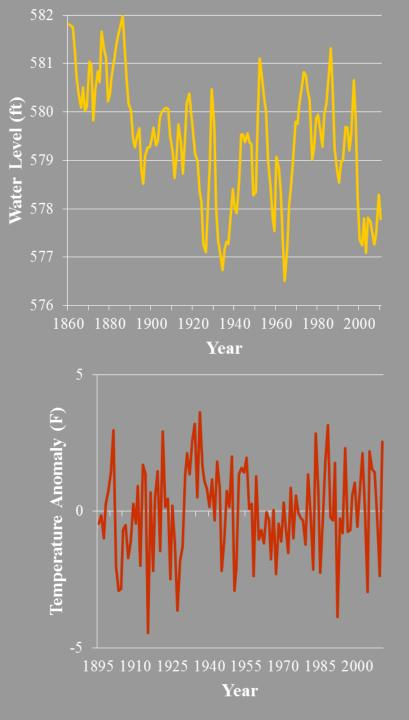
- General Climate Description
- Vulnerabilities
 - Floods
 - Severe thunderstorms
 - Summer growing conditions (heat, drought, and excessive rain)
 - Heat waves
 - Great Lakes water levels
 - Winter storms

Contents of Draft Midwest Climatology

• Trends

- Precipitation
- Temperature
- Extreme precipitation
- Cold waves
- Heat waves
- Growing Season
- Lake Michigan-Huron levels
- Ice Cover
- Humidity
- Frequently Asked Questions
- Sources





Possible Model Datasets

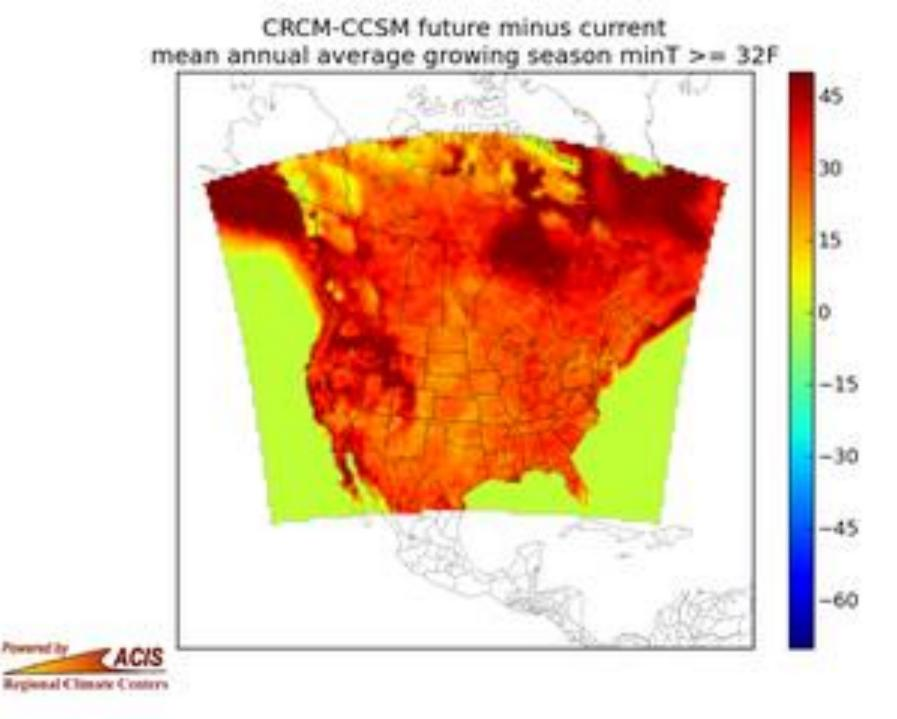
- CMIP3 simulations
- Statistically downscaled data from the CMIP3
- Regional climate model simulations
 - NARCCAP
 - Other regional climate model simulations

Issues

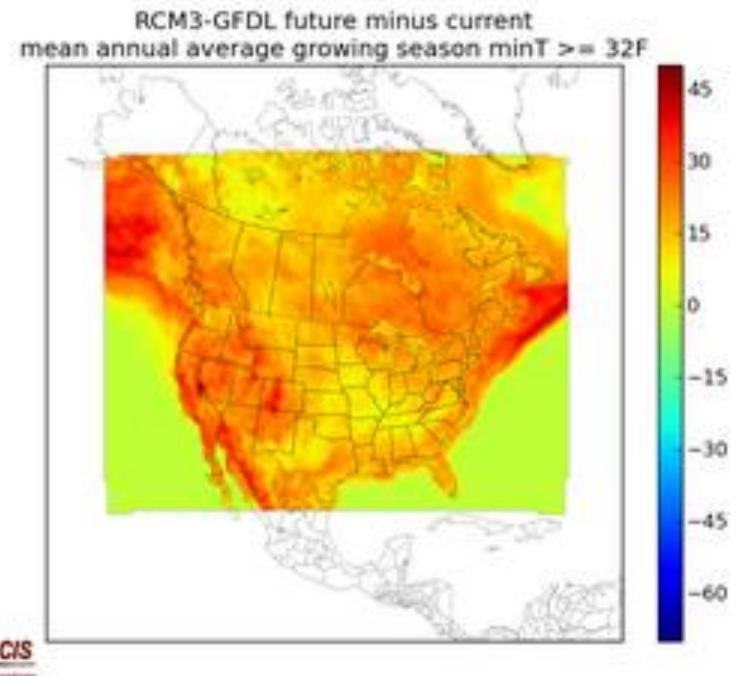
- Information Quality Act
- Impacts and Adaptation relevant derived variables

Secondary Variables

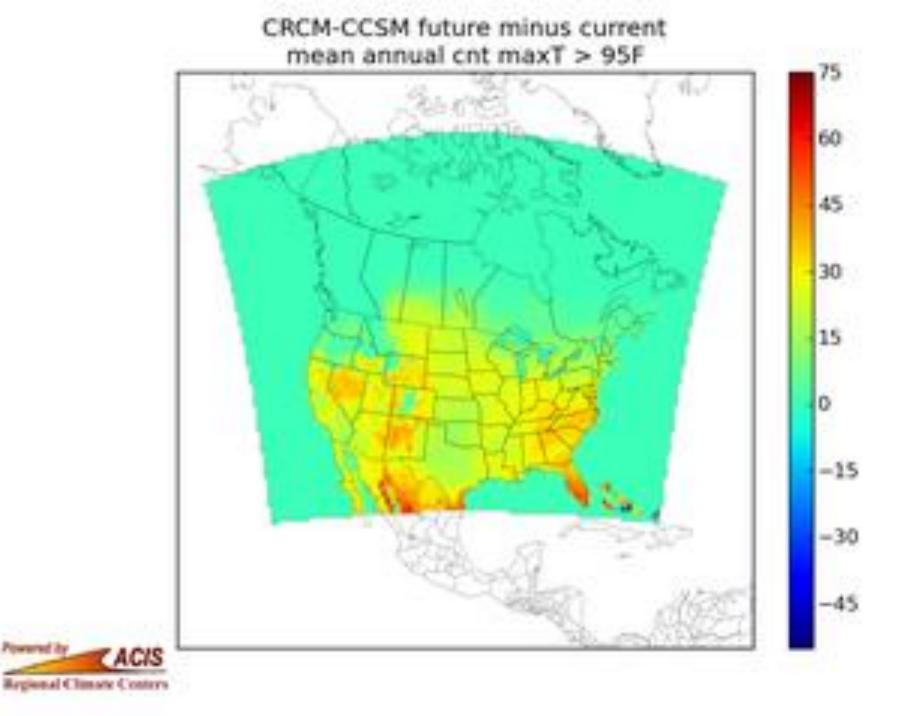
- Seasonal and annual temperature changes for mean and variability
- Seasonal and annual precipitation changes for mean and variability
- Changes in drought frequency and intensity (measured by the PDSI)
- Changes in precipitation extremes (return periods, #days above thresholds, multi-day events)
- Changes in temperature extremes [threshold (both fixed and percentile-based) exceedances, heat/cold wave (multi-day events) frequency and intensity)]
- Frost-free season changes
- Changes in # of frost days
- Changes in degree days
- Snow cover changes
- Snow water equivalent changes

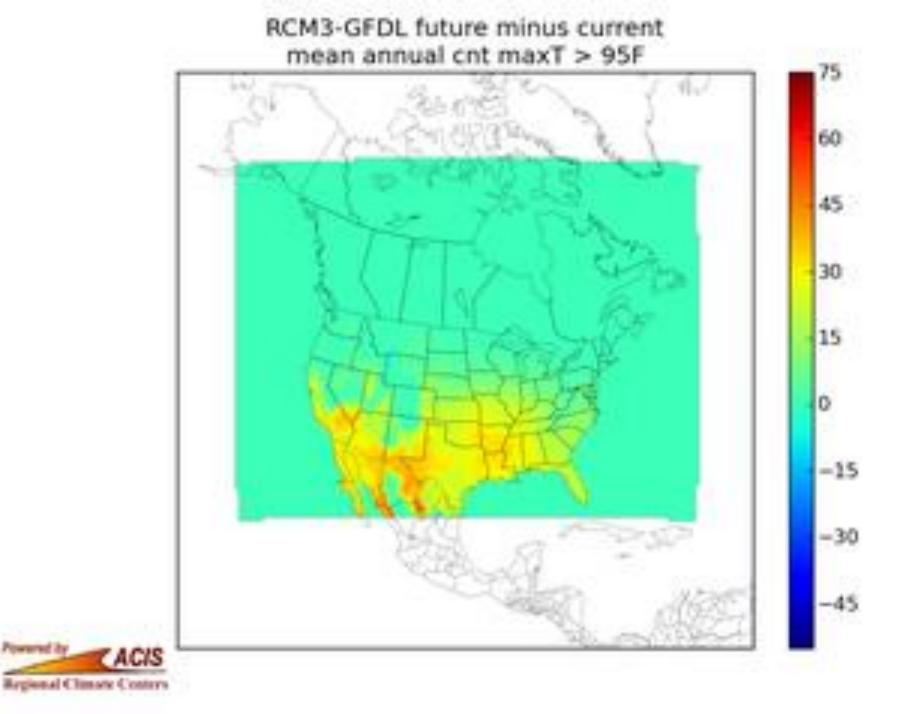


and the



Regional Climate Contern





Points/Questions

- Use of NARCCAP simulations in the NCA
 Highly probable
- Publication of results information quality act
- Use of studies in regional outlooks
- Participation in regional and sectoral teams

 Both climatologies and outlooks
- Very short timeline for initial preparation
- Funding (or lack thereof)